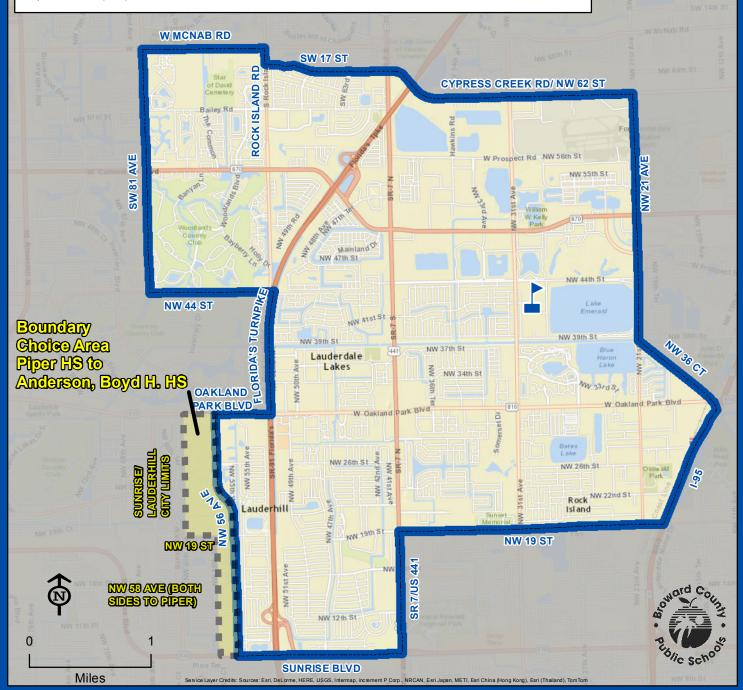
## **ANDERSON, BOYD HIGH SCHOOL**

3050 NW 41 STREET LAUDERDALE LAKES, FLORIDA 33309 754-322-0200

**Boundary Choice Area Magnet School** 

**Boundary Choice Area:** Ninth through twelfth grade students residing within the area boundared by the Sunrise/Lauderhill city limits and Oakland Park Boulevard, east along Oakland Park Boulevard to NW 56 Avenue, south along NW 56 Avenue to Sunrise Boulevard, west along Sunrise Boulevard to NW 58 Avenue, north along NW 59 Avenue to NW 19 Street, west along NW 19 Street to the Sunrise/Lauderhill city limits, north along the Sunrise/Lauderhill city limits to Oakland Park Boulevard are assigned to Piper High School with a choice to attend Boyd Anderson High School.

Students interested in attending the boundary choice area school must apply. Application information is available online at browardschools.com/dsa, or through the Demographics & Student Assignments Department at (754) 321-2480.



HIS MAP IS FOR CONCEPTUAL PURPOSES ONLY AND SHOULD NOT BE USED FOR LEGAL BOUNDARY DETERMINATION.

# ATLANTIC TECHNICAL COLLEGE &

#### **TECHNICAL HIGH SCHOOL**

4700 COCONUT CREEK PARKWAY COCONUT CREEK, FLORIDA 33063 754-321-5100

**Magnet School** 



HIS MAP IS FOR CONCEPTUAL PURPOSES ONLY AND SHOULD NOT BE USED FOR LEGAL BOUNDARY DETERMINATIONS

Golf Club

817

Park

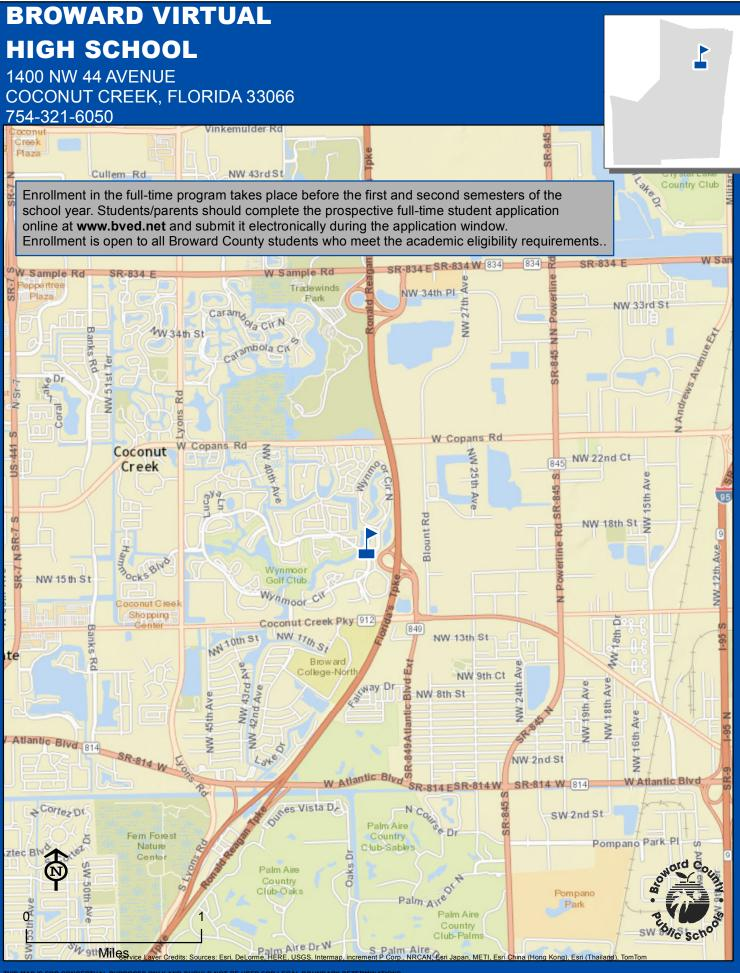
Broadview

Park

SF 17th S1

N/S

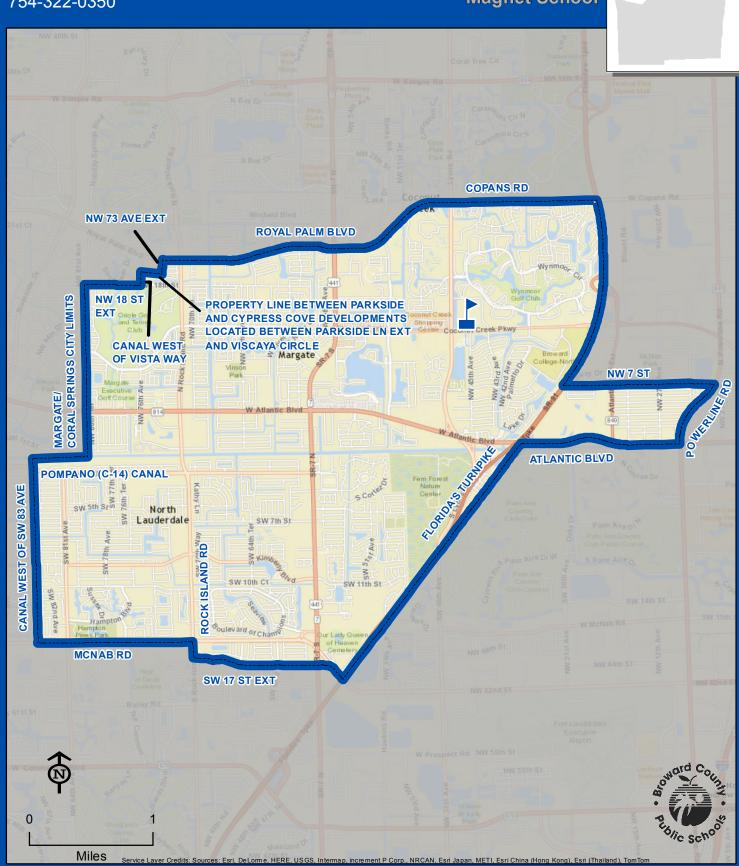
Miles

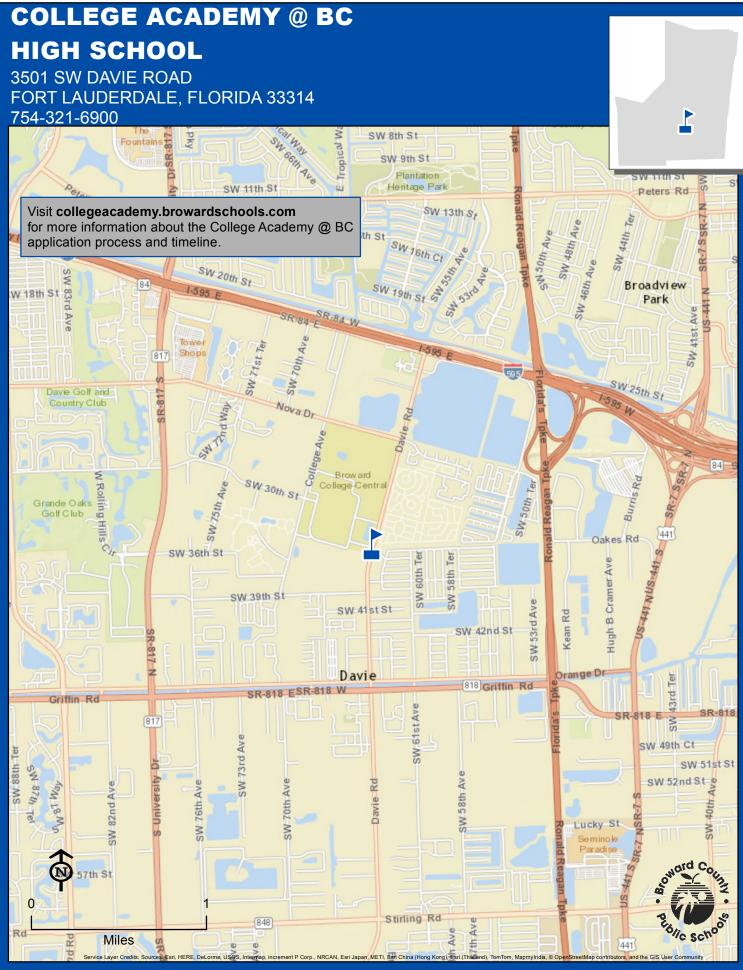


## **COCONUT CREEK HIGH SCHOOL**

1400 NW 44 AVENUE COCONUT CREEK, FLORIDA 33066 754-322-0350

**Magnet School** 





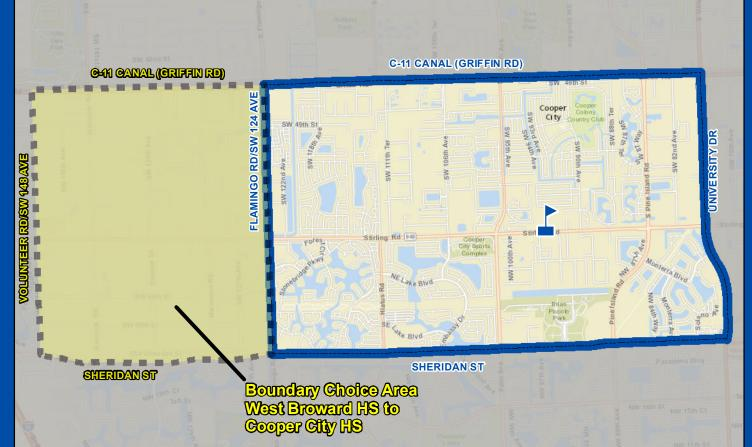
HIS MAP IS FOR CONCEPTUAL PURPOSES ONLY AND SHOULD NOT BE USED FOR LEGAL BOUNDARY DETERMINATION

#### **COOPER CITY HIGH SCHOOL**

9401 STIRLING ROAD COOPER CITY, FLORIDA 33328 754-323-0200

**Boundary Choice Area**Innovative Program





**Boundary Choice Area:** Ninth through twelfth grade students residing within the area boundared by Griffin Road and Flamingo Road/SW 124 Avenue, south along Flamingo Road/SW 124 Avenue to Sheridan Street, west along Sheridan Street to Volunteer Road/SW 148 Avenue, north along Volunteer Road/SW 148 Avenue to Griffin Road, east along Griffin Road to Flamingo Road/SW 124 Avenue are assigned to West Broward High School with a choice to attend Cooper City High School

Students interested in attending the boundary choice area school must apply. Application information is available online at browardschools.com/dsa, or through the Demographics & Student Assignments Department at (754) 321-2480.



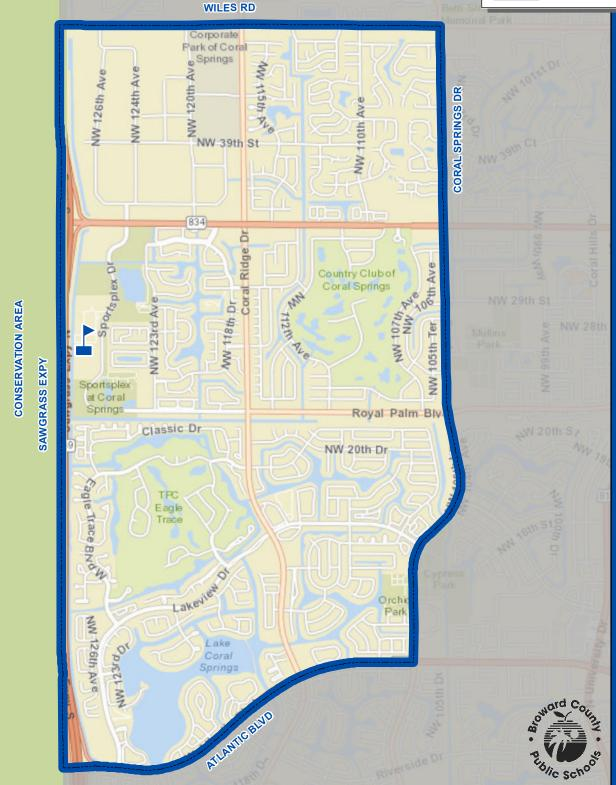
Public school

Miles

Service Layer Credits: Sources: Esri, DeLome, HERE, USGS, Intermap, increment P Corp., NRCAN, Esri Japan, METI, Esri China (Hong Kong), Esri (Thailand), TomTom

## **CORAL GLADES HIGH SCHOOL**

2700 SPORTSPLEX DRIVE CORAL SPRINGS, FLORIDA 33065 754-322-1250



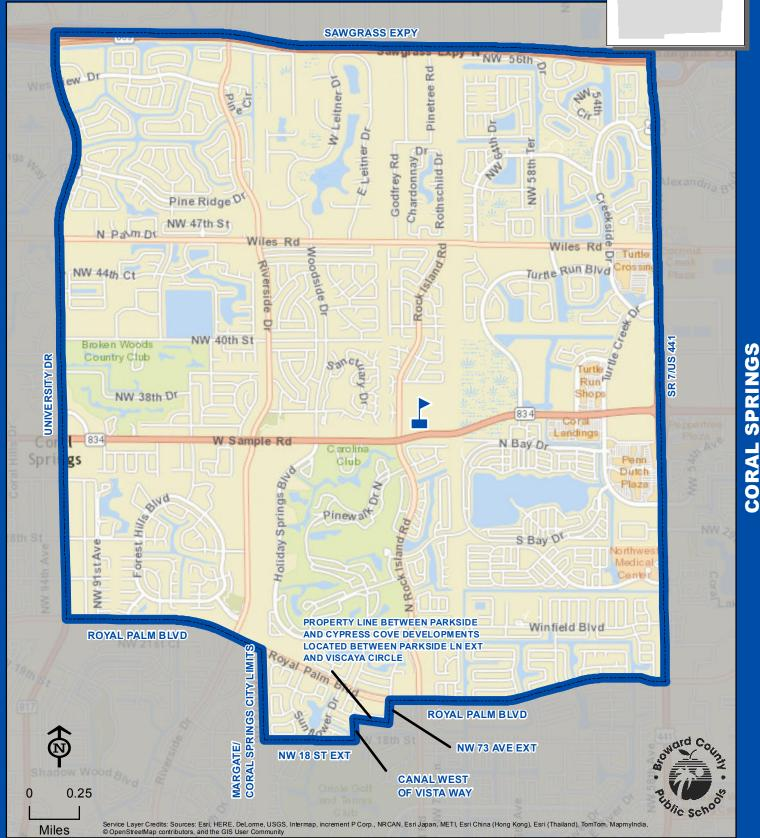
0.25

Miles

## **CORAL SPRINGS HIGH SCHOOL**

7201 W SAMPLE ROAD **CORAL SPRINGS, FLORIDA 33065** 754-322-0500

**Innovative Program** 



## **CYPRESS BAY HIGH SCHOOL**

18600 VISTA PARK BOULEVARD WESTON, FLORIDA 33332 754-323-0350

**Innovative Program** 

High school students residing in the Conservation Area from the Miami-Dade County line to Interstate I-75 attend West Broward High School.

SW 26th St

C-11 CANAL (GRIFFIN RD)

Service Layer Credits: Sources: Esri, HERE, DeLorme, USGS, Intermap, increment P Corp., NRCAN, Esri Japan, METI, Esri China (Hong Kon Esri (Thailand), TomTom, MapmyIndia, © OpenStreetMap contributors, and the GIS User Community

THIS MAP IS FOR CONCEPTUAL PURPOSES ONLY AND SHOULD NOT BE USED FOR LEGAL BOUNDARY DETERMINATIONS

INDIAN TRACE

BONAVENTURE

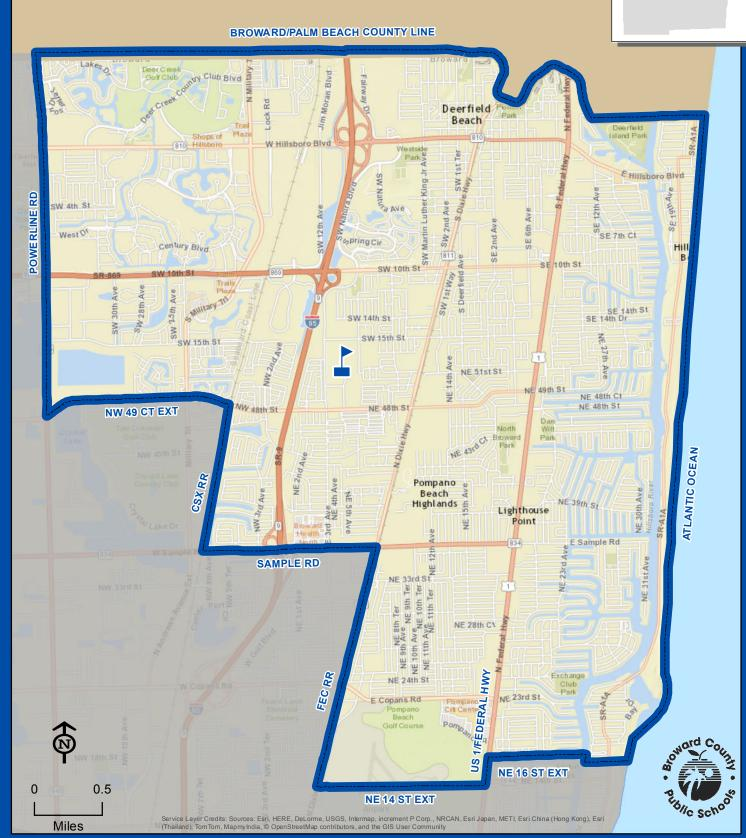
Miles

**US27** 

## **DEERFIELD BEACH HIGH SCHOOL**

910 SW 15 STREET
DEERFIELD BEACH, FLORIDA 33441
754-322-0650

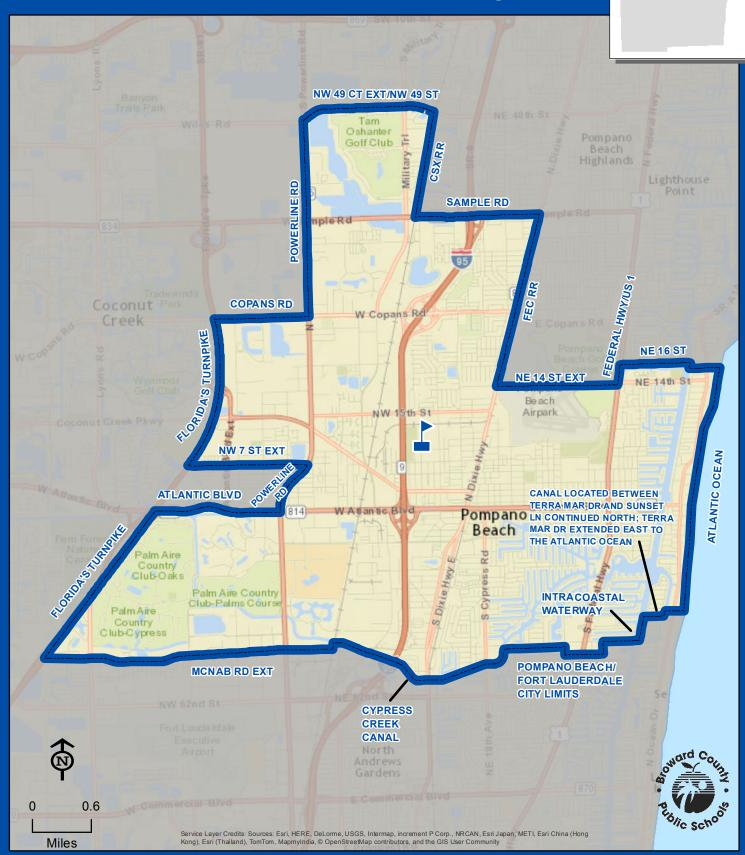
Innovative Program Magnet School



## **ELY, BLANCHE HIGH SCHOOL**

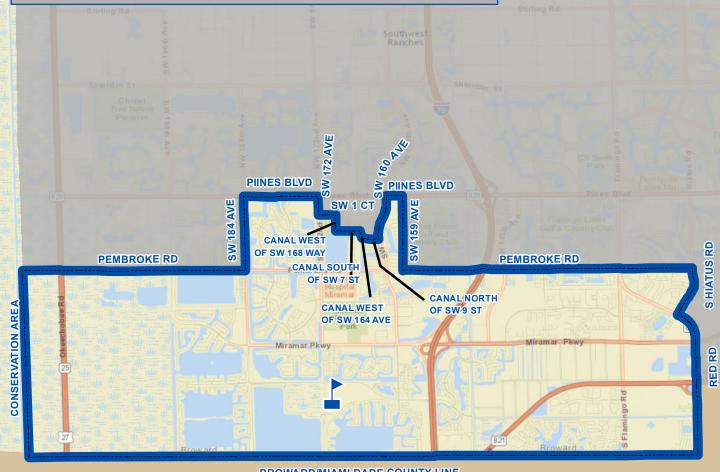
1201 NW 6 AVENUE POMPANO BEACH, FLORIDA 33060 754-322-0950

**Magnet School** 

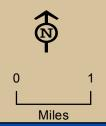




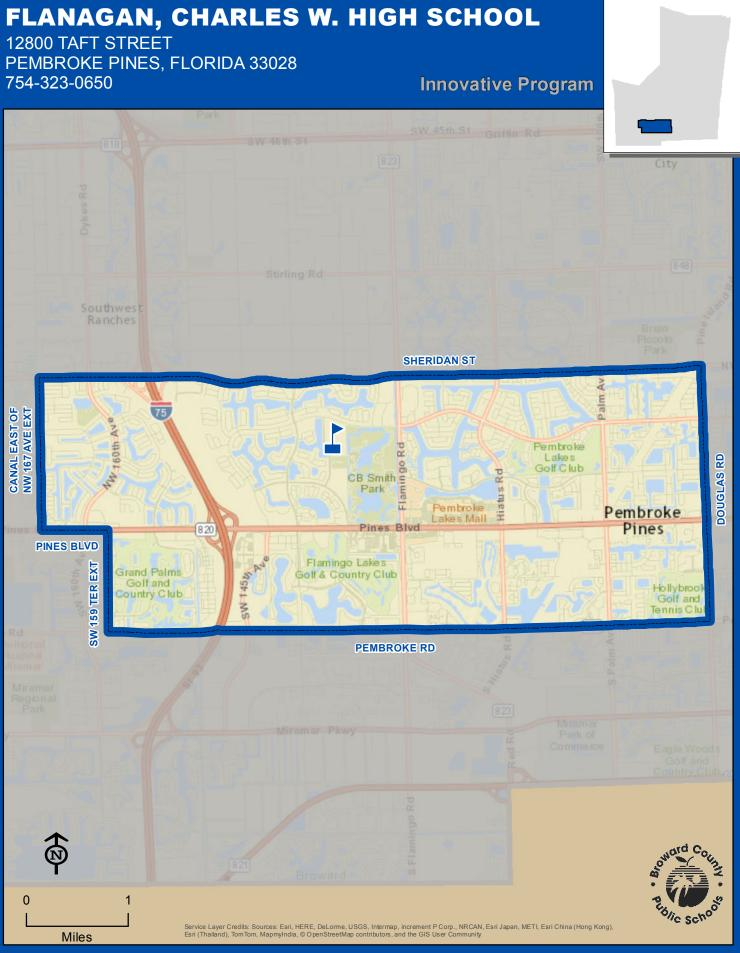
the Miami-Dade County line to Interstate I-75 attend West Broward High School.



**BROWARD/MIAMI-DADE COUNTY LINE** 



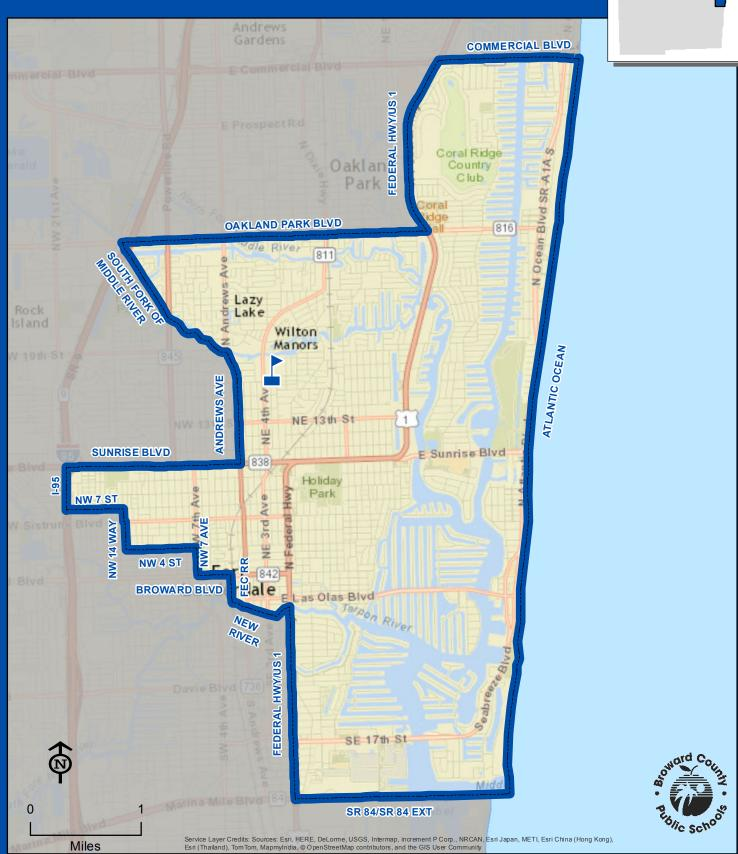
Service Layer Credits: Sources: Esri, HERE, DeLorme, USGS, Intermap, increment P Corp., NRCAN, Esri Japan, METI, Esri China (Hong Kong), Esri (Thailand), TomTom, MapmyIndia, © OpenStreetMap contributors, and the GIS User Community



## FORT LAUDERDALE HIGH SCHOOL

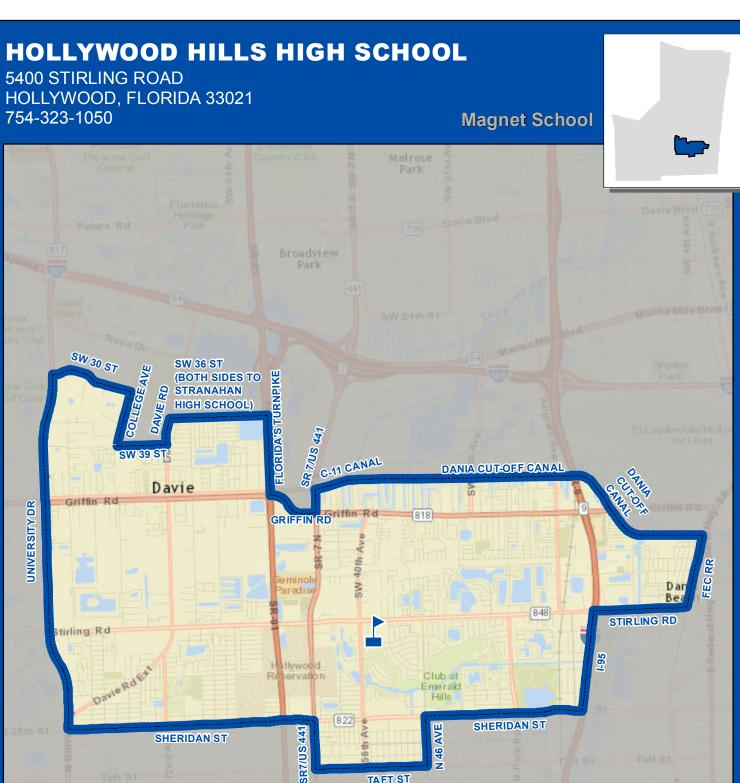
1600 NE 4 AVENUE FORT LAUDERDALE, FLORIDA 33305 754-322-1100

**Magnet School** 



HIS MAP IS FOR CONCEPTUAL PURPOSES ONLY AND SHOULD NOT BE USED FOR LEGAL BOUNDARY DETERMINATIONS



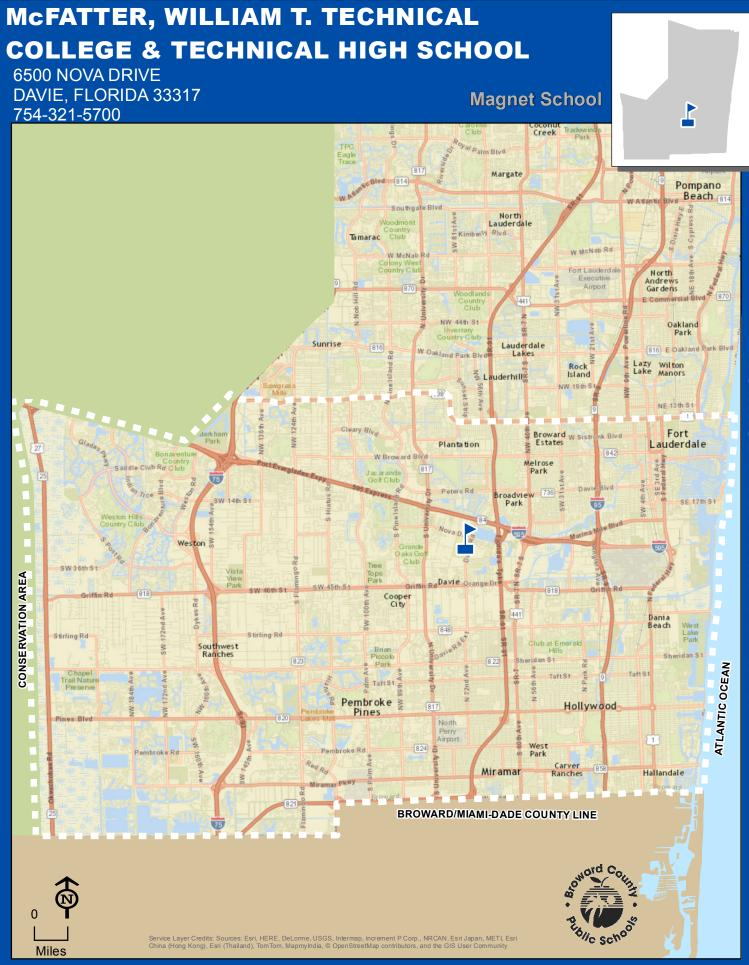


Service Layer Credits: Sources: Esri, HERE, DeLorme, USGS, Intermap, increment P Corp., NRCAN, Esri Japan, METI, Esri China (Hong Kong), Esri (Thailand), TomTom, MapmyIndia, © OpenStreetMap contributors, and the GIS User Community Miles

SHERIDAN ST

TAFT ST





## **MIRAMAR HIGH SCHOOL**

3601 SW 89 AVENUE MIRAMAR, FLORIDA 33025 754-323-1350

**Magnet School** 



BROWARD/MIAMI-DADE COUNTY LINE



0.65

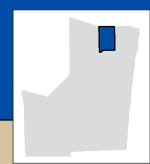
Miles

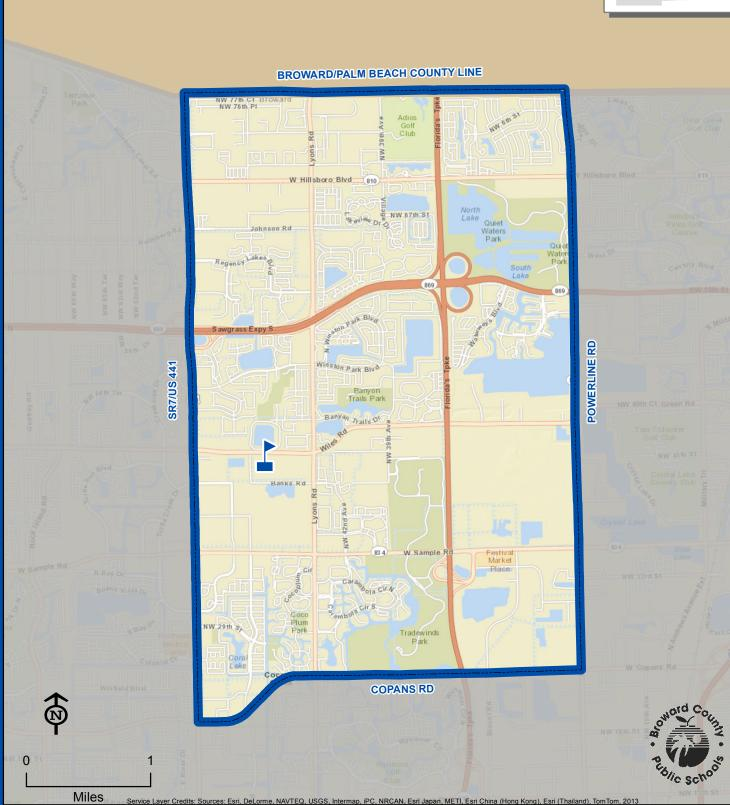
Service Layer Credits: Sources: Esri, HERE, DeLorme, USGS, Intermap, increment P Corp., NRCAN, Esri Japan, METI, Esri China (Hong Kong), Esri (Thailand), TomTom, MapmyIndia, © OpenStreetMap contributors, and the GIS User Community



## **MONARCH HIGH SCHOOL**

5050 WILES ROAD COCONUT CREEK, FLORIDA 33073 754-322-1400





THIS MAP IS FOR CONCEPTUAL PURPOSES ONLY AND SHOULD NOT BE USED FOR LEGAL BOUNDARY DETERMINATIO

## **NORTHEAST HIGH SCHOOL**

700 NE 56 STREET OAKLAND PARK, FLORIDA 33334 754-322-1550

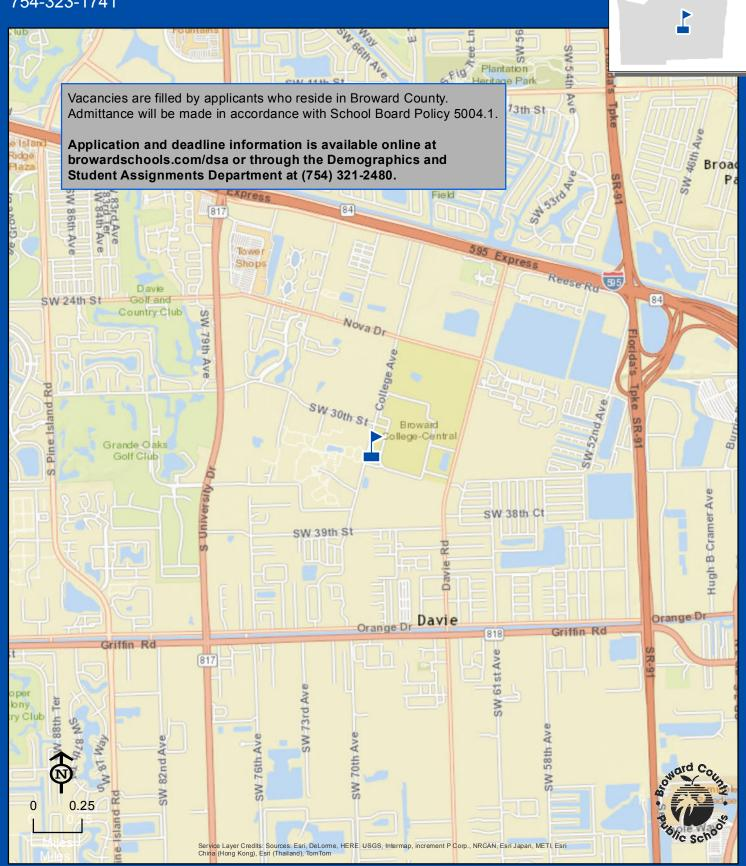
**Magnet School** 



THIS MAP IS FOR CONCEPTUAL PURPOSES ONLY AND SHOULD NOT BE USED FOR LEGAL BOUNDARY DETERMINATIONS

## **NOVA HIGH SCHOOL**

3600 COLLEGE AVENUE DAVIE, FLORIDA 33314 754-323-1741

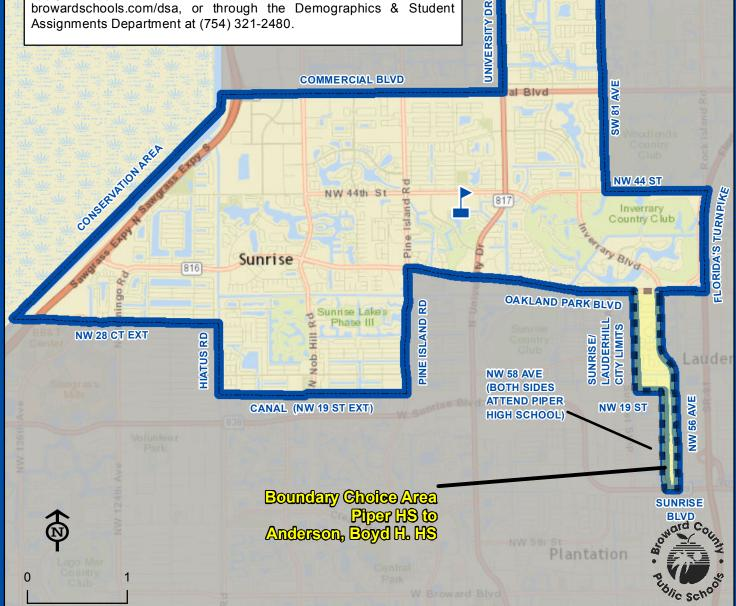


**MCNAB RD** 



Boundary Choice Area: Ninth through twelfth grade students residing within the area boundared by the Sunrise/Lauderhill city limits and Oakland Park Boulevard, east along Oakland Park Boulevard to NW 56 Avenue, south along NW 56 Avenue to Sunrise Boulevard, west along Sunrise Boulevard to NW 58 Avenue, north along NW 59 Avenue to NW 19 Street, west along NW 19 Street to the Sunrise/Lauderhill city limits, north along the Sunrise/Lauderhill city limits to Oakland Park Boulevard are assigned to Piper High School with a choice to attend Boyd Anderson High School.

Students interested in attending the boundary choice area school must information apply. Application is available online browardschools.com/dsa, or through the Demographics & Student Assignments Department at (754) 321-2480.



CEPTUAL PURPOSES ONLY AND SHOULD NOT BE USED FOR LEGAL BOUNDARY DETERMINATIONS

Miles

## **PLANTATION HIGH SCHOOL**

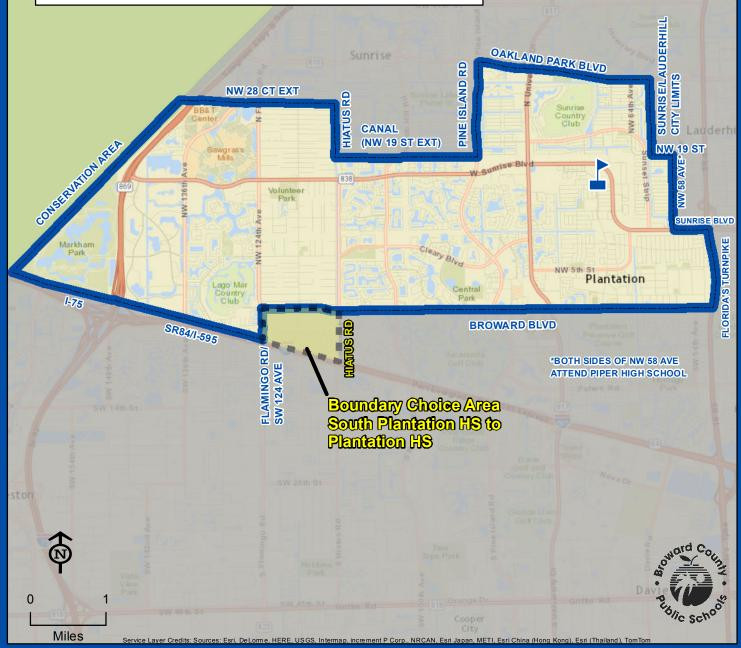
6901 NW 16 STREET PLANTATION, FLORIDA 33313 754-322-1850

**Boundary Choice Area Magnet School Innovative Program** 



Boundary Choice Area: Ninth through twelfth grade students residing within the area boundared south of Broward Boulevard, east of Flamingo Road, north of the New River Canal and west of Hiatus Road are assigned to South Plantation High School with a choice to attend Plantation High School.

Students interested in attending the boundary choice area school must Application information available apply. is online browardschools.com/dsa, or through the Demographics & Student Assignments Department at (754) 321-2480.



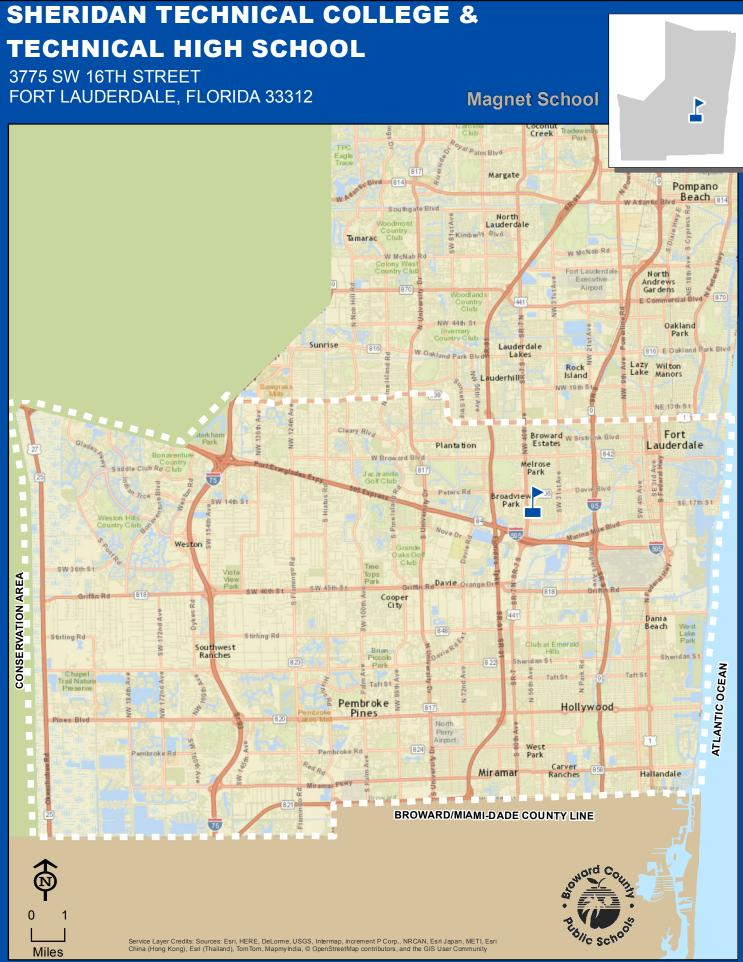
## **POMPANO BEACH HIGH SCHOOL**

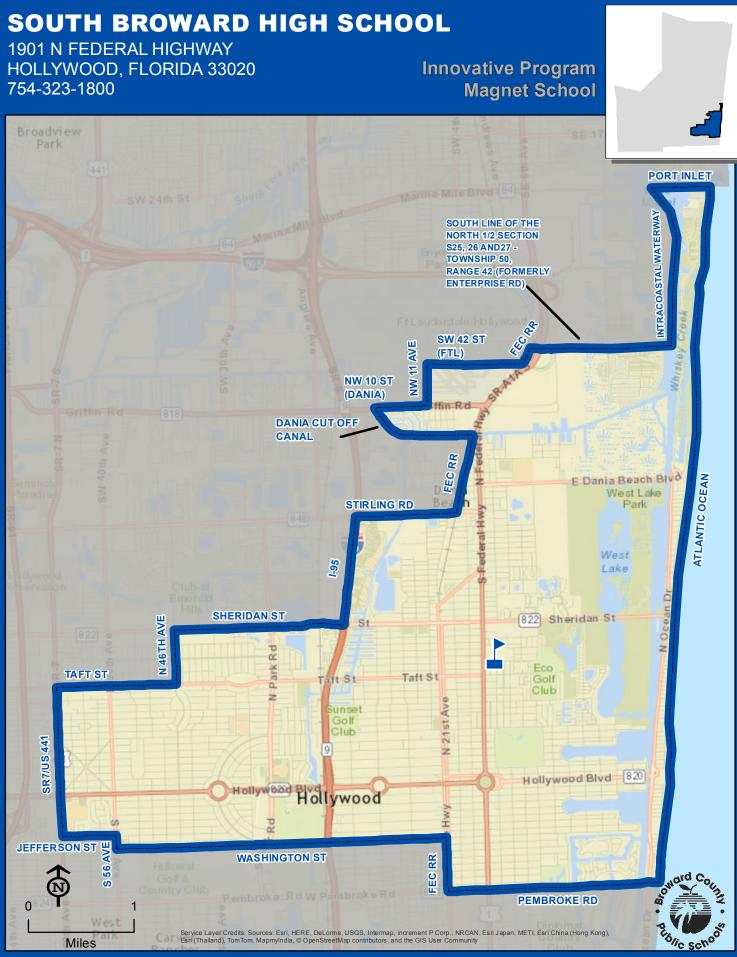
600 NE 13 AVENUE POMPANO BEACH, FLORIDA 33060 754-322-2000

**Magnet School** 

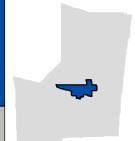


HIS MAP IS FOR CONCEPTUAL PURPOSES ONLY AND SHOULD NOT BE USED FOR LEGAL BOUNDARY DETERMINATION.





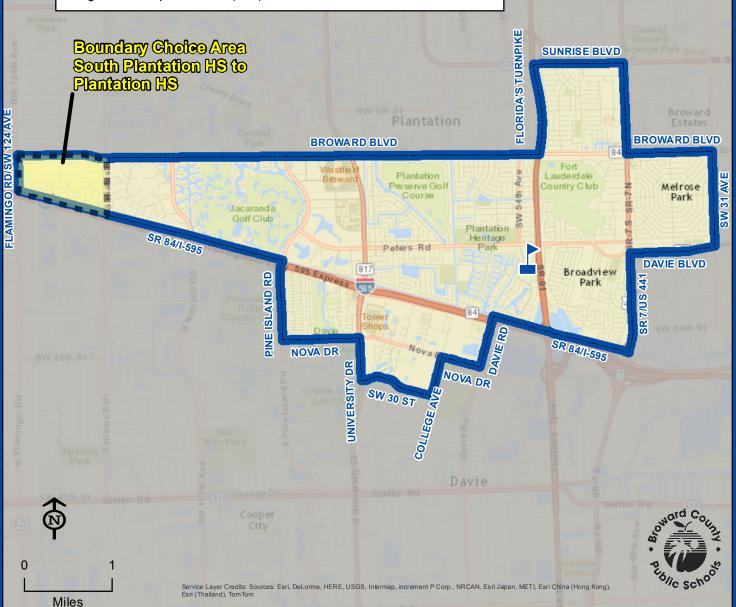
THIS MAP IS FOR CONCEPTUAL PURPOSES ONLY AND SHOULD NOT BE USED FOR LEGAL BOUNDARY DETERMINATIONS



Lakes

**Boundary Choice Area:** Ninth through twelfth grade students residing within the area boundared south of Broward Boulevard, east of Flamingo Road, north of the New River Canal and west of Hiatus Road are assigned to South Plantation High School with a choice to attend Plantation High School.

Students interested in attending the boundary choice area school must apply. Application information is available online at browardschools.com/dsa, or through the Demographics & Student Assignments Department at (754) 321-2480.



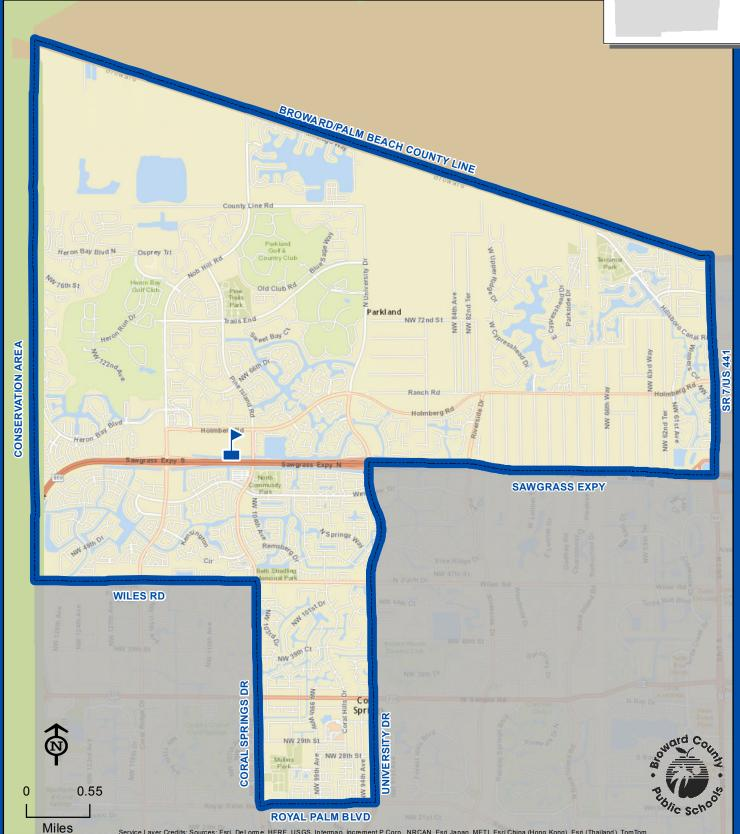
HIS MAP IS FOR CONCEPTUAL PURPOSES ONLY AND SHOULD NOT BE USED FOR LEGAL BOUNDARY DETERMINATIONS

# STONEMAN DOUGLAS, MARJORY

## **HIGH SCHOOL**

5901 PINE ISLAND ROAD PARKLAND, FLORIDA 33076 754-322-2150

**Innovative Program** 

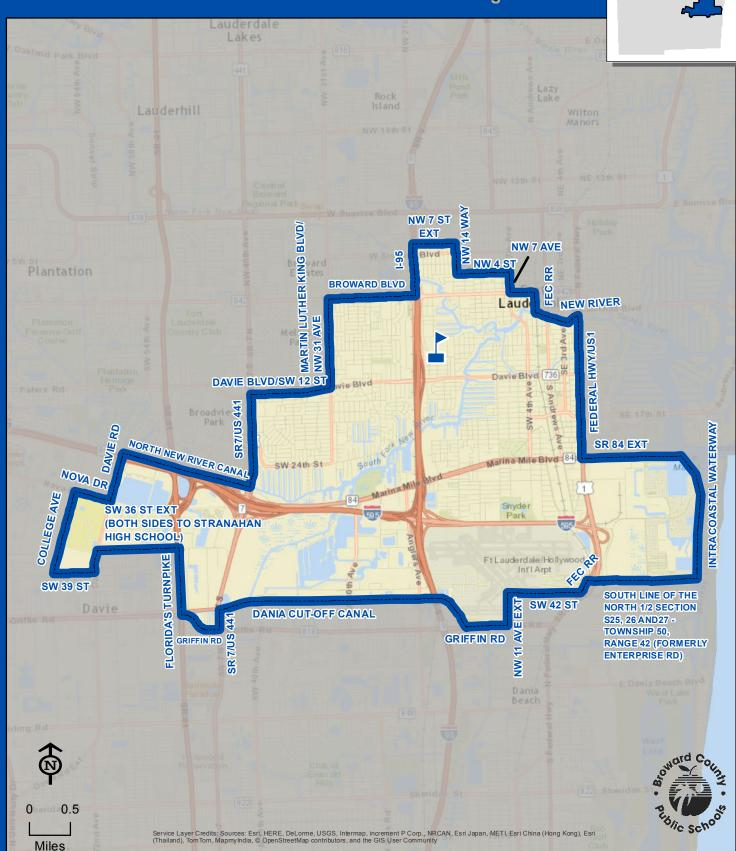


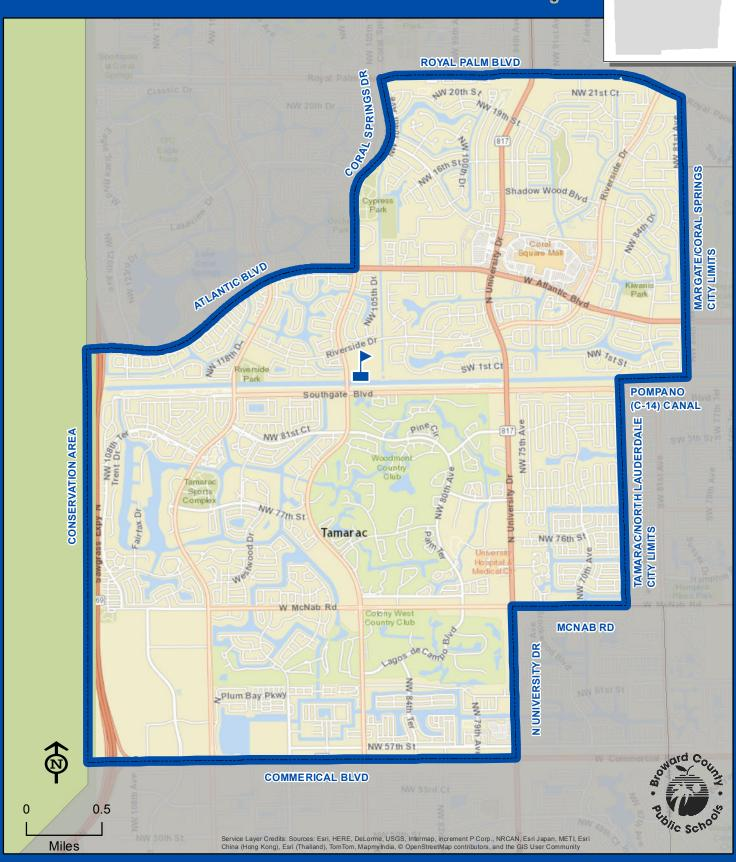
HIS MAP IS FOR CONCEPTUAL PURPOSES ONLY AND SHOULD NOT BE USED FOR LEGAL BOUNDARY DETERMINATIONS

## STRANAHAN HIGH SCHOOL

1800 SW 5 PLACE FORT LAUDERDALE, FLORIDA 33312 754-323-2100

**Magnet School** 

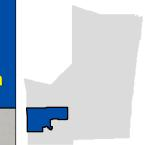




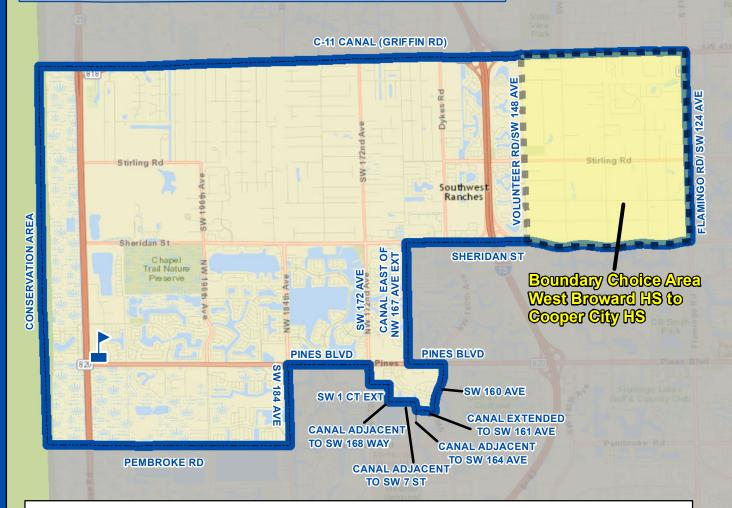
#### **WEST BROWARD HIGH SCHOOL**

**500 NW 209 AVENUE** PEMBROKE PINES, FLORIDA 33029 754-323-2600

#### **Boundary Choice Area**



High school students residing in the Conservation Area from the Miami-Dade County line to Interstate I-75 attend West Broward High School.



Boundary Choice Area: Ninth through twelfth grade students residing within the area boundared by Griffin Road and Flamingo Road/SW 124 Avenue, south along Flamingo Road/SW 124 Avenue to Sheridan Street, west along Sheridan Street to Volunteer Road/SW 148 Avenue, north along Volunteer Road/SW 148 Avenue to Griffin Road, east along Griffin Road to Flamingo Road/SW 124 Avenue are assigned to West Broward High School with a choice to attend Cooper City High School

Students interested in attending the boundary choice area school must apply. Application information is available online at browardschools.com/dsa, or through the Demographics & Student Assignments Department at (754) 321-2480.



Service Layer Credits: Sources: Esri, DeLorme, HERE, USGS, Intermap, increment P Corp., NRCAN, Esri Japan, METI, Esri China (Hong Kong), Esri (Thailand), TomTom

THIS MAP IS FOR CONCEPTUAL PURPOSES ONLY AND SHOULD NOT BE USED FOR LEGAL BOUNDARY DETERMINATION.

Service Layer Credits: Sources: Esri, HERE, DeLorme, USGS, Intermap, increment P Corp., NRCAN, Esri Japan, METI, Esri China (Hong Kong), Esri (Thailand), TomTom, MapmyIndia, © OpenStreetMap contributors, and the GIS User Community

Miles